Understanding our groundwater systems – insights from the UK Lowland Catchment Research Programme (LOCAR)

Howard Wheater, Imperial College London, - with acknowledgements to colleagues at BGS, CEH, Lancaster, Reading & Imperial

LOCAR – a £10 million programme

Science and Policy drivers Limitations of UK experimental

Limitations of UK experimental hydrology base

- uplands/small scale Management pressures

- lowlands/ larger scale

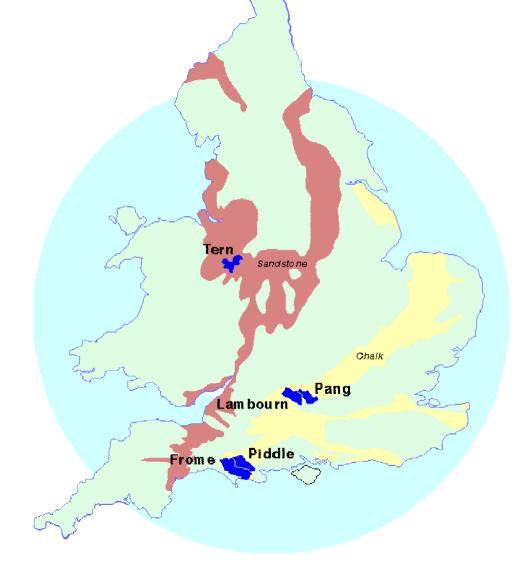
Lowland permeable catchments

- linking surface water and groundwater

Water Framework Directive

- ecological quality

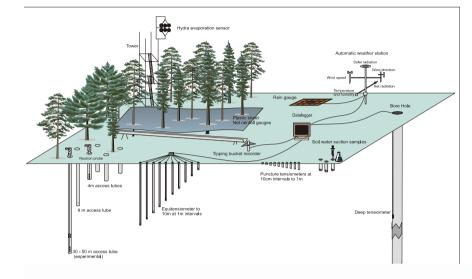
Need for new interdisciplinary science




Scientific Aims

- To develop an improved understanding of hydrological, hydrogeological, geomorphological and ecological interactions within permeable catchment systems, and their associated aquatic habitats, at different spatial and temporal scales and for different land uses;
- To develop improved modelling tools to inform and support the integrated management of lowland catchment systems.

Recharge site



Experimental groundwater arrays





Water quality

Instruments

The HYDRA: actual evaporation in the Pang/Lambourn

LOCAR SCIENCE PROJECTS I

Evaporation

- Assessment of new methods to estimate grid or catchment evaporation using satellite and ground-based measurements.
- The influence of woodlands on recharge in the Pang catchment

Soils

- Flow and transport of water in the Chalk unsaturated zone **Groundwater**
- Characterising permeability and groundwater flow in Chalk catchments using tracer techniques
- Investigation of groundwater flow heterogeneity in the Chalk aquifer using detailed borehole arrays and stochastic modelling techniques
- Assessing stream-groundwater interactions in lowland chalk catchments using hydrogeophysical characterisation of the riparian zone

LOCAR SCIENCE PROJECTS II

• Towards a methodology for determining the pattern and magnitude of recharge through drift deposits

Sediments

- The fine sediment budgets of lowland permeable catchments and their implications for nutrient and contaminant transfer
- Fine sediment and nutrient dynamics in lowland permeable streams: establishing the significance of biotic processes for sediment modification
- Vegetation management influences on fine sediment and propagule dynamics within groundwater-fed rivers: implications for river management, restoration and riparian biodiversity.

LOCAR SCIENCE PROJECTS III

Nutrients


 Hydrogeochemical functioning of lowland permeable catchments: from process understanding to environmental management

Ecology

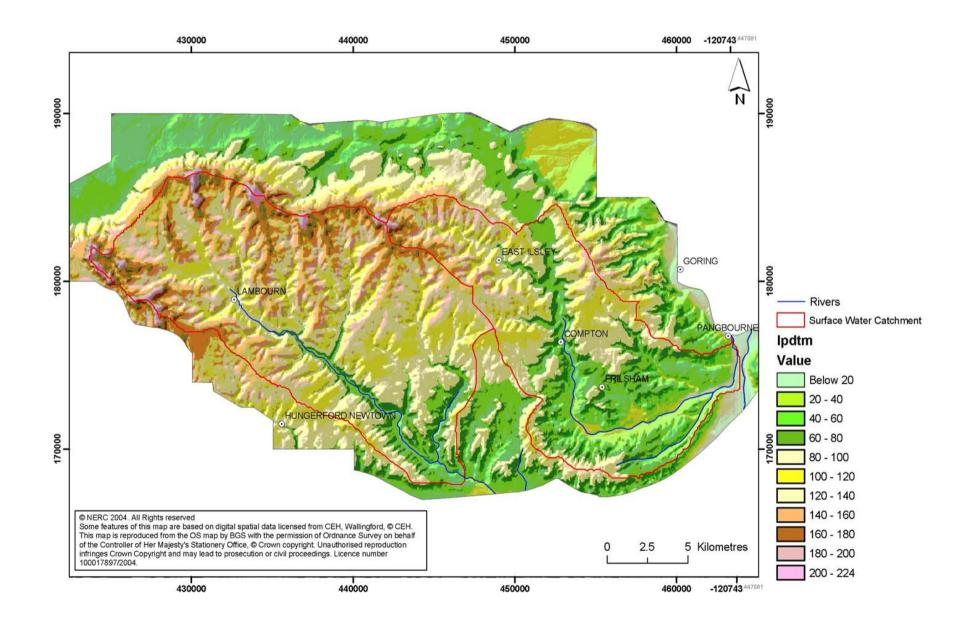
- Utilisation of off-river habitats by lowland river fishes: influences of flow regime and land-use change
- Ecological significance of surface and subsurface exchange in lowland channels

Hydrology of the Pang and Lambourn

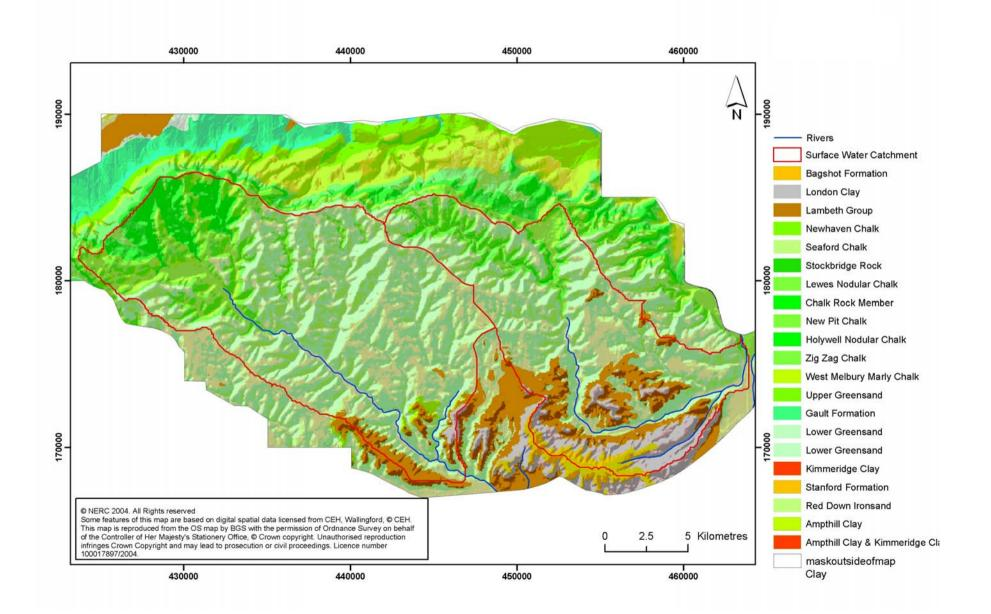
The Chalk



Pang and Lambourn topography and river system

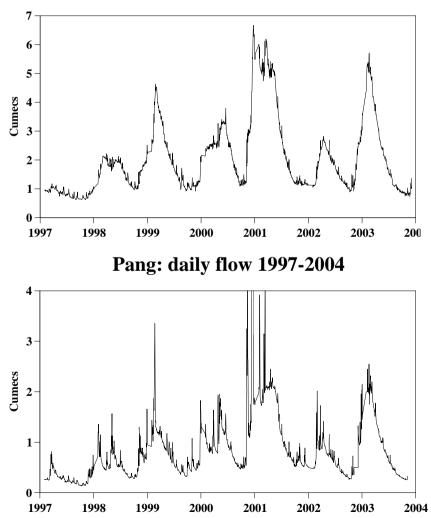


Solid Geology

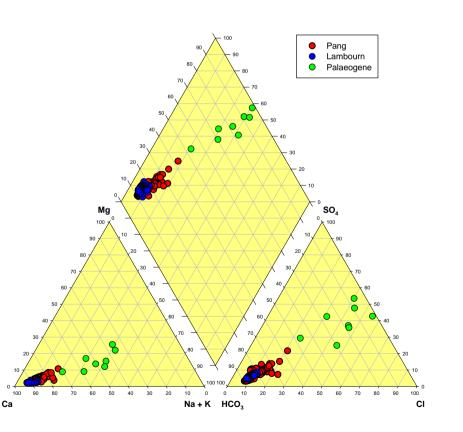


Stream hydrographs

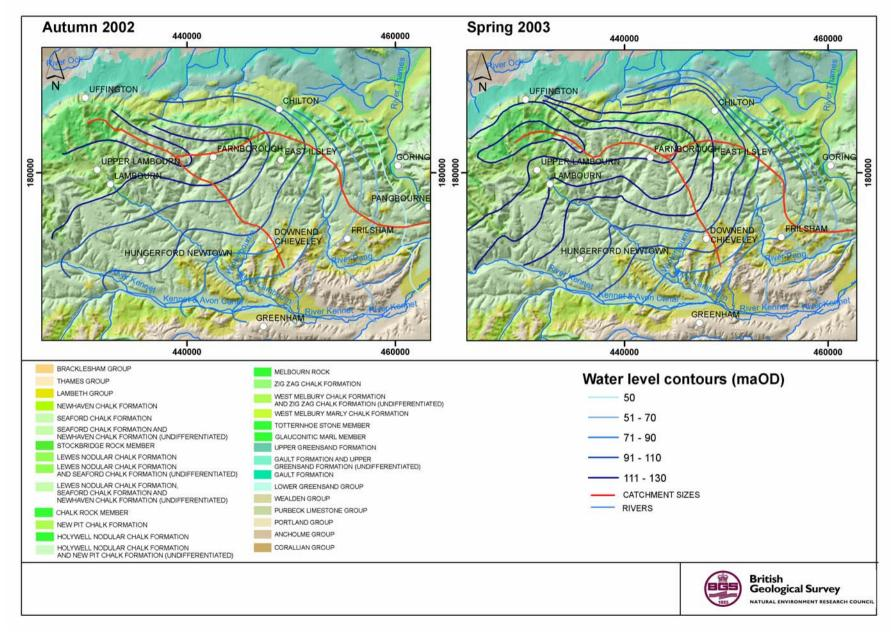
Lambourn: daily flow 1997-2004



Hydrochemistry of the Pang, Lambourn and Palaeogene

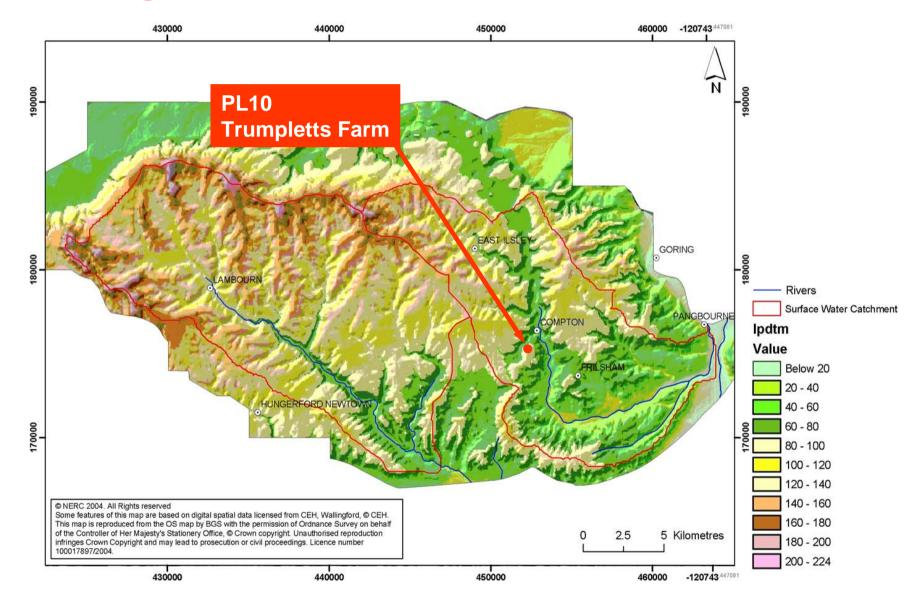


Seasonal variation in catchment area

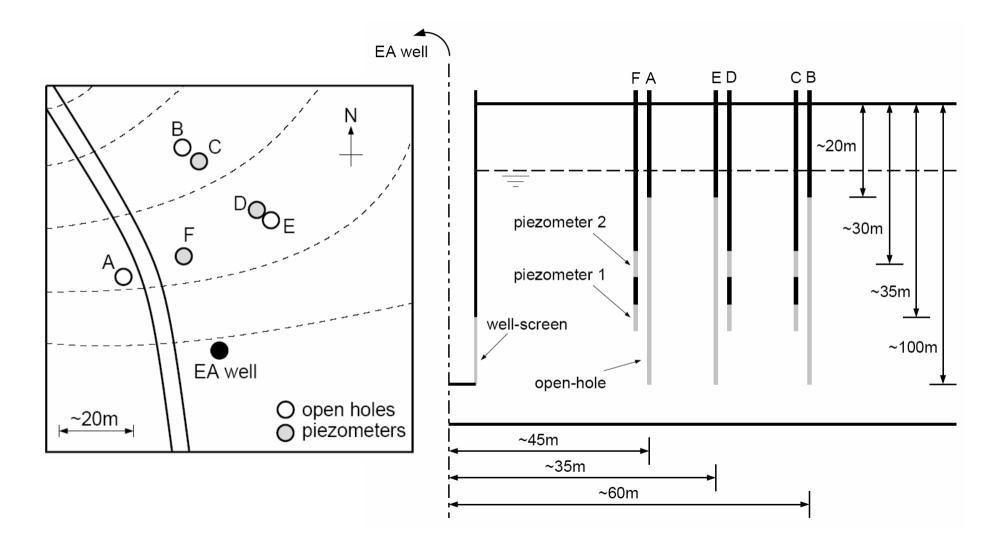


Chalk groundwater

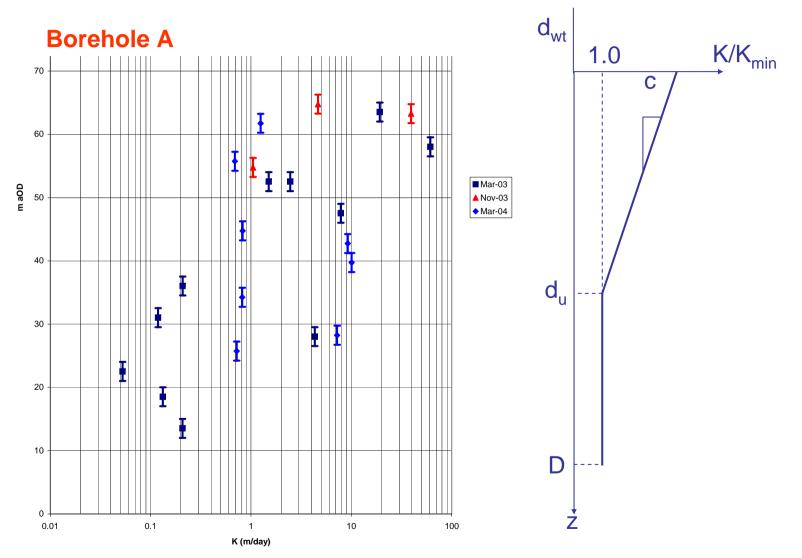
Pang-Lambourn catchment




Site layout

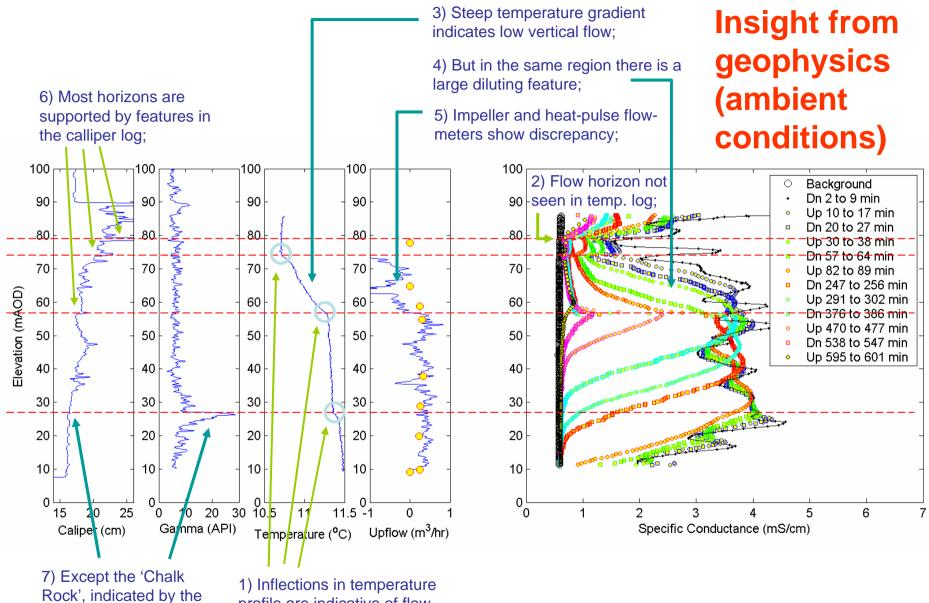


Packer Test Results



Videoscan logs for Borehole A

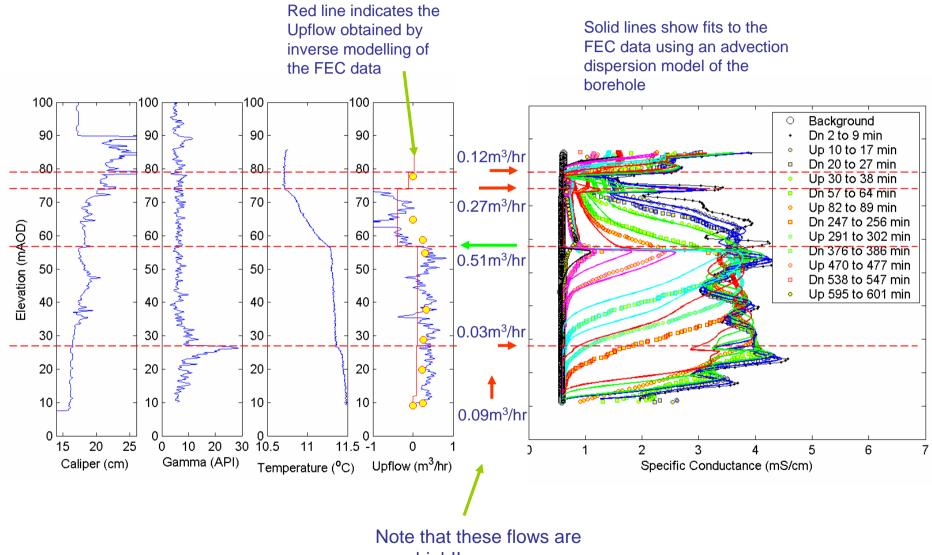




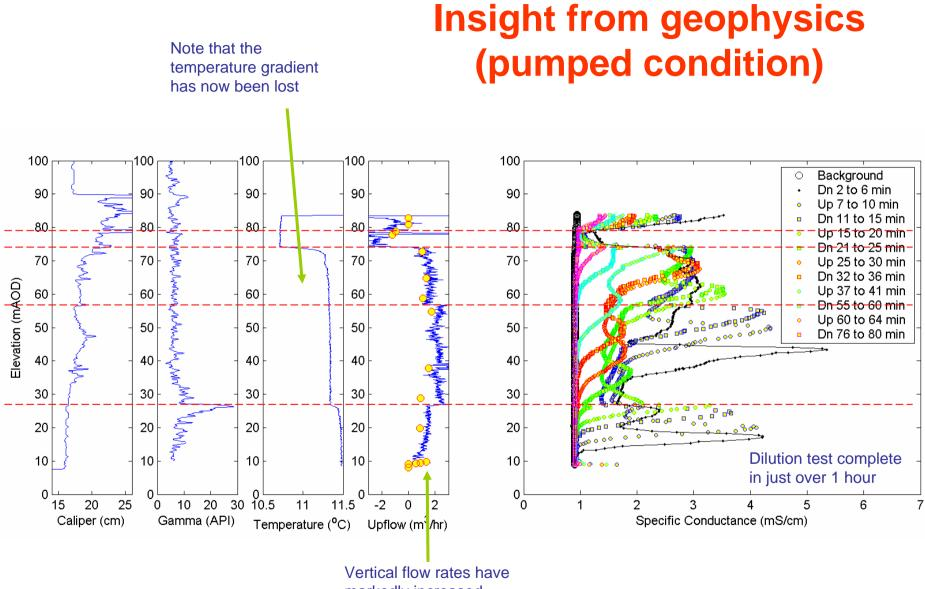
he profile are indicative of flow horizons:

Gamma log.

Inversion of in/outflows from FEC logs

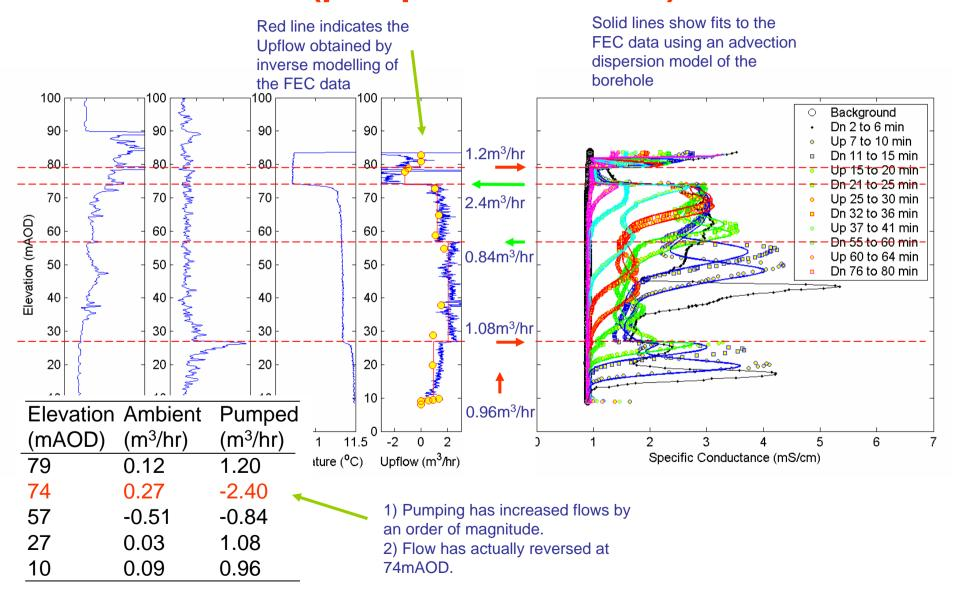


very high!!

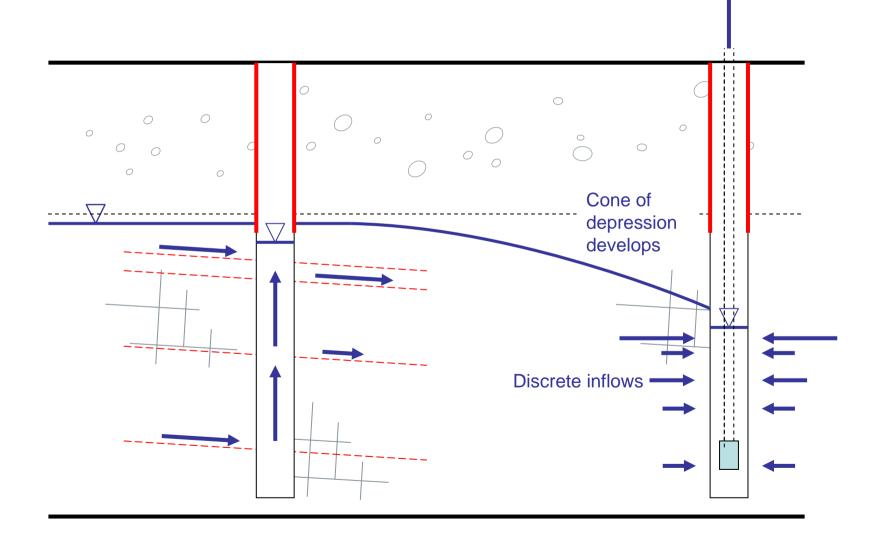


markedly increased

Inversion of in/outflows from FEC logs (pumped conditions)

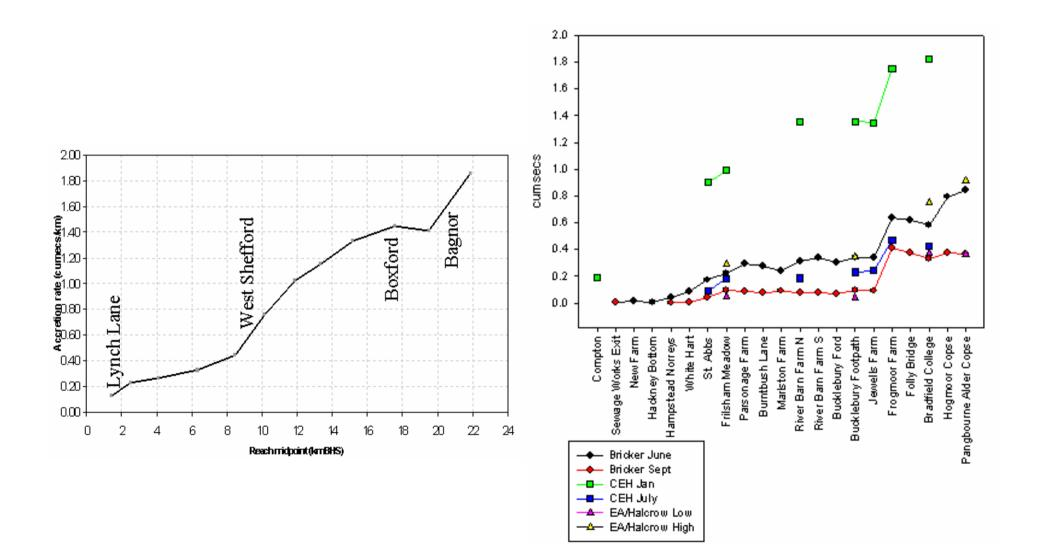


Implication of drilling a borehole and pumping an abstraction well

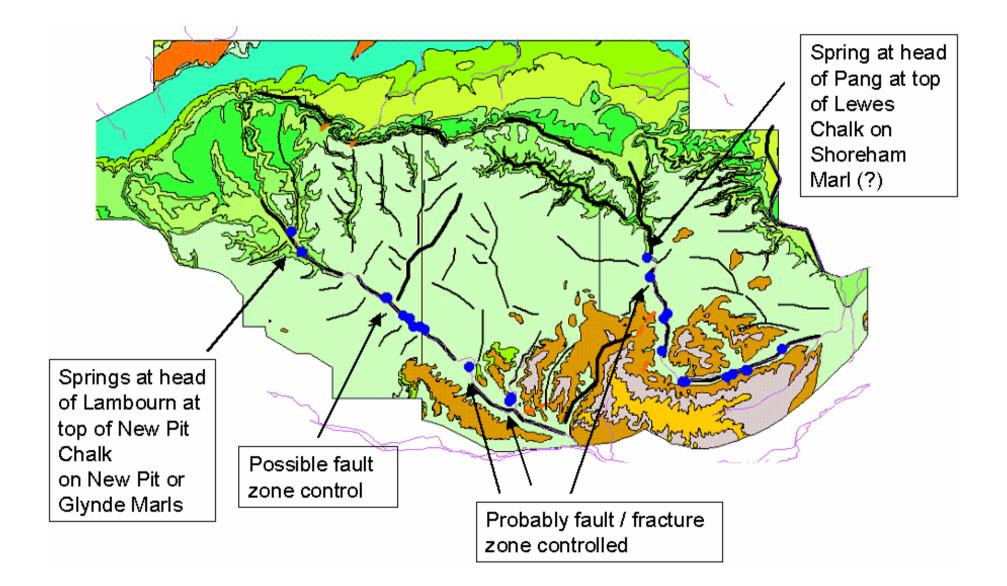


Stream-aquifer interactions

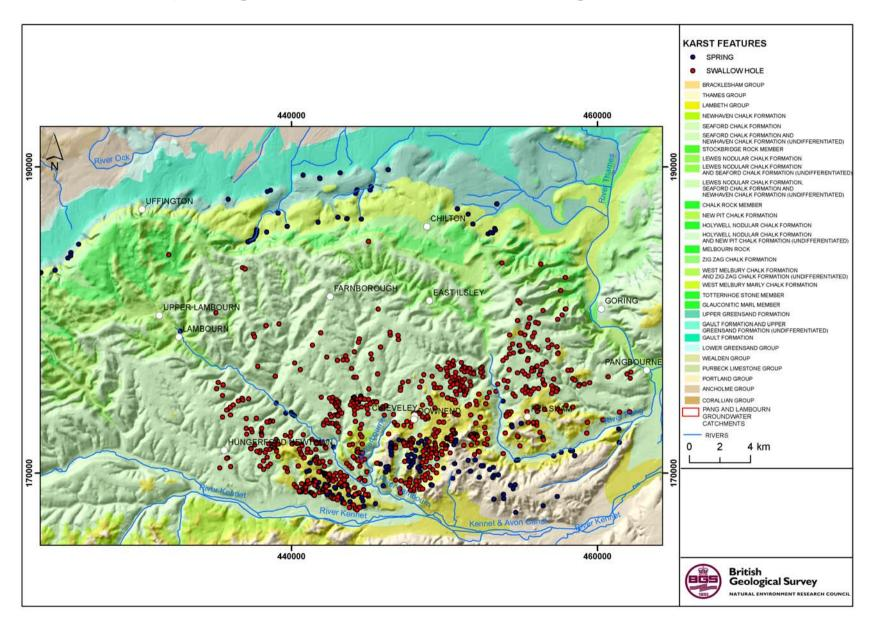
Flow accretion in the Pang and Lambourn



Structure and control on springs



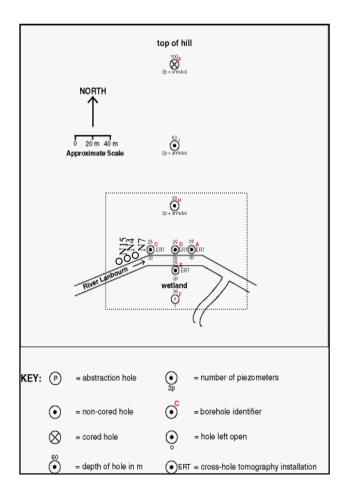
Springs and sinks on Pang/Lambourn

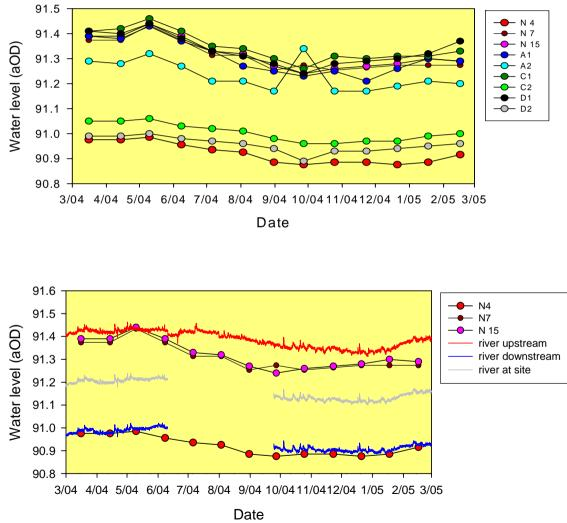


Boxford Site borehole transects

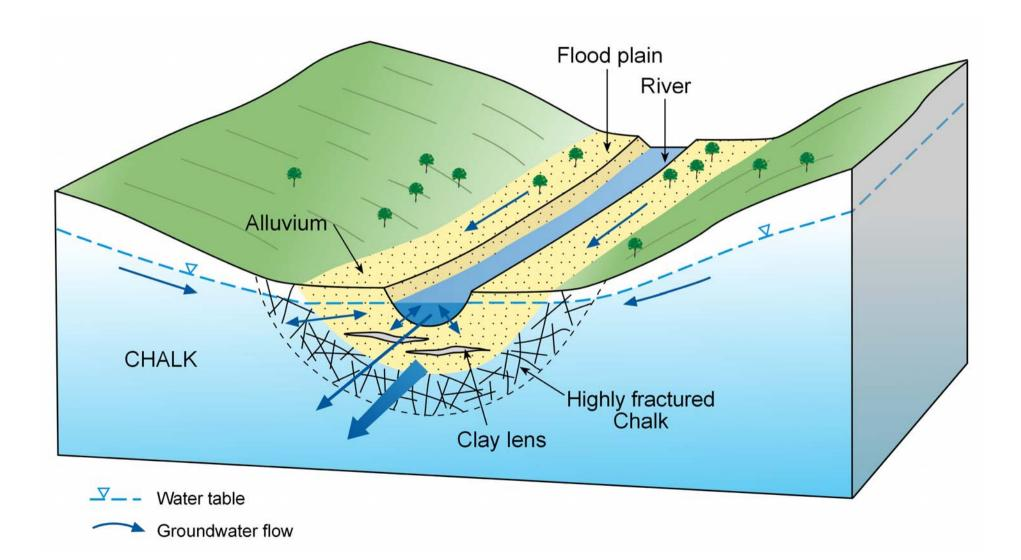


Water levels at Westbrook, River Lambourn



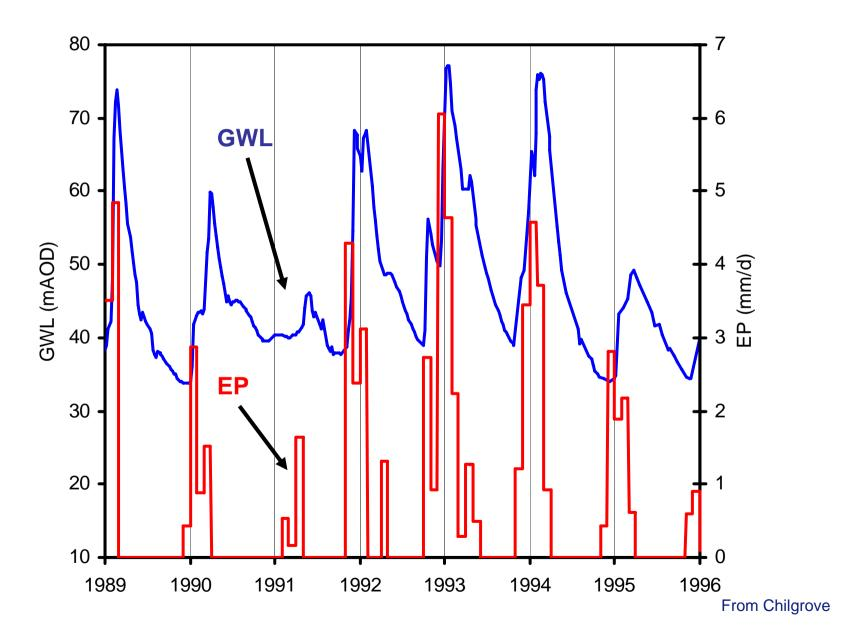


Flow mechanisms in the river corridor

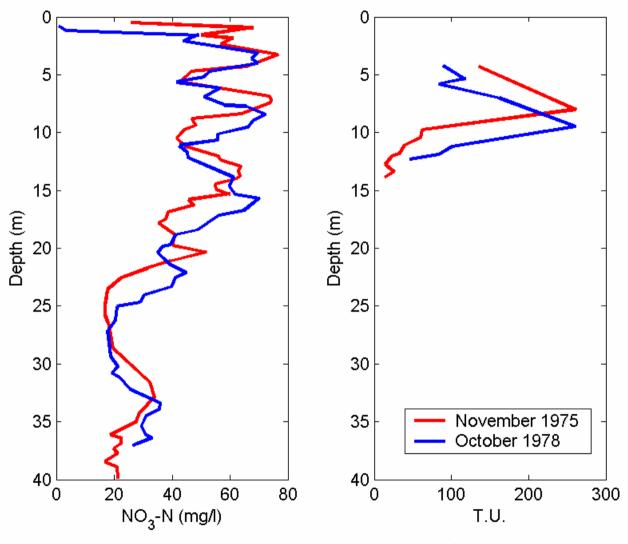


The Chalk unsaturated zone

Fast water table response

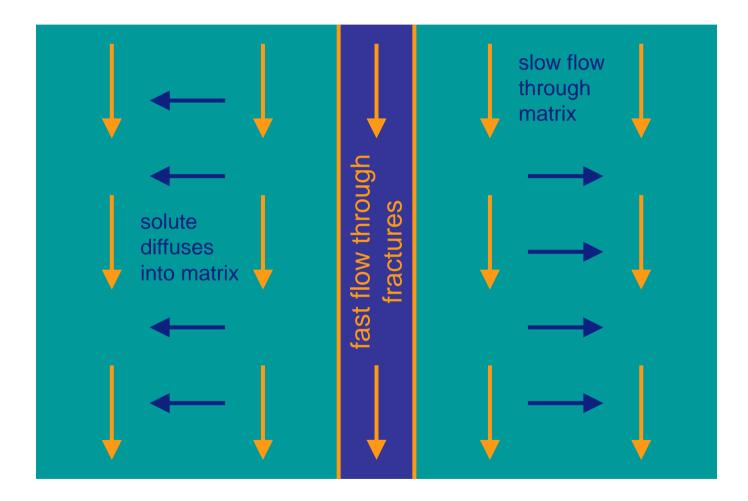


Slow solute migration

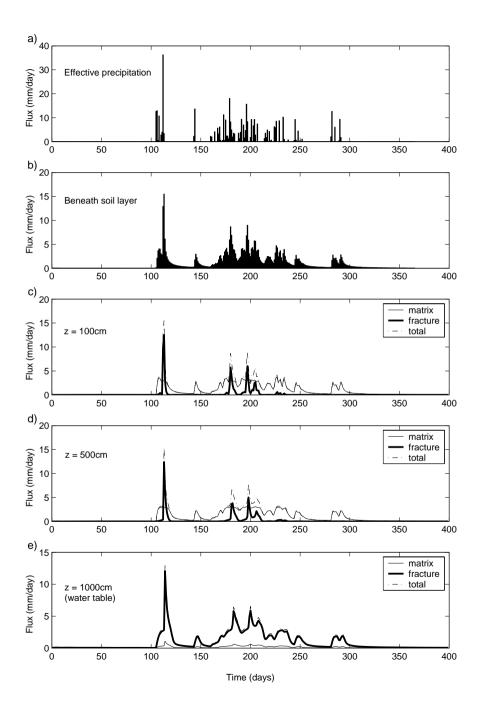


acquired from Oakes et al. (1981)

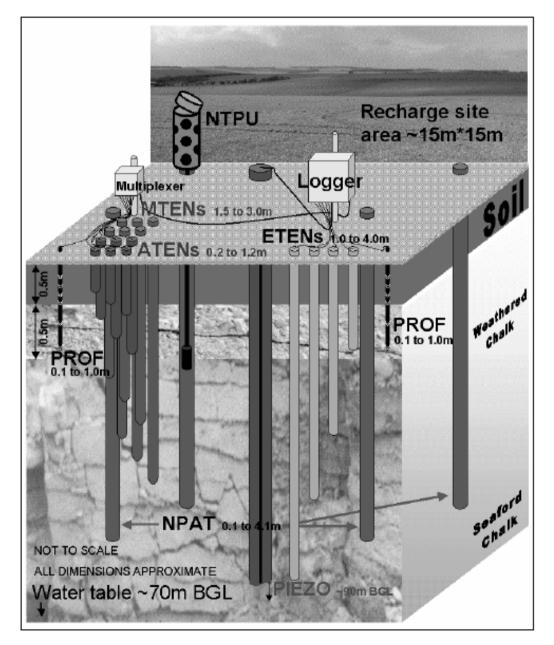
Conceptual dual permeability model



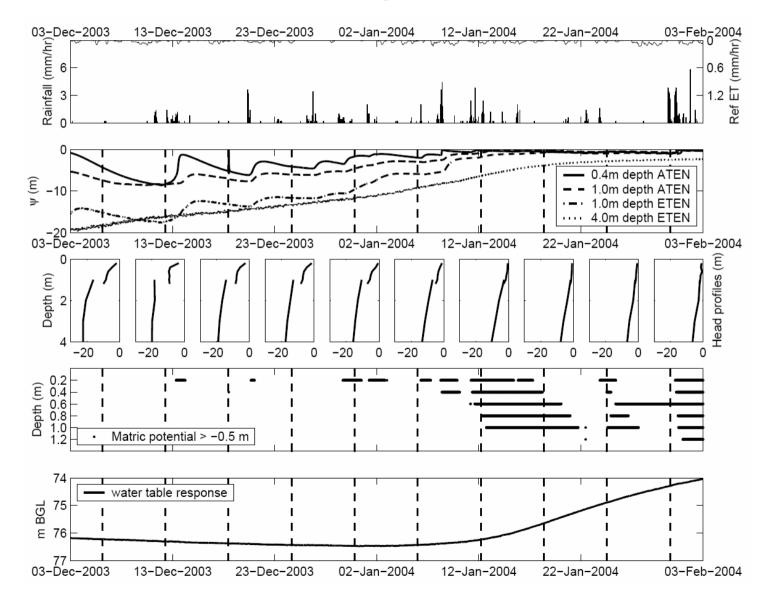
Simulation of unsaturated zone matrix-fracture interactions



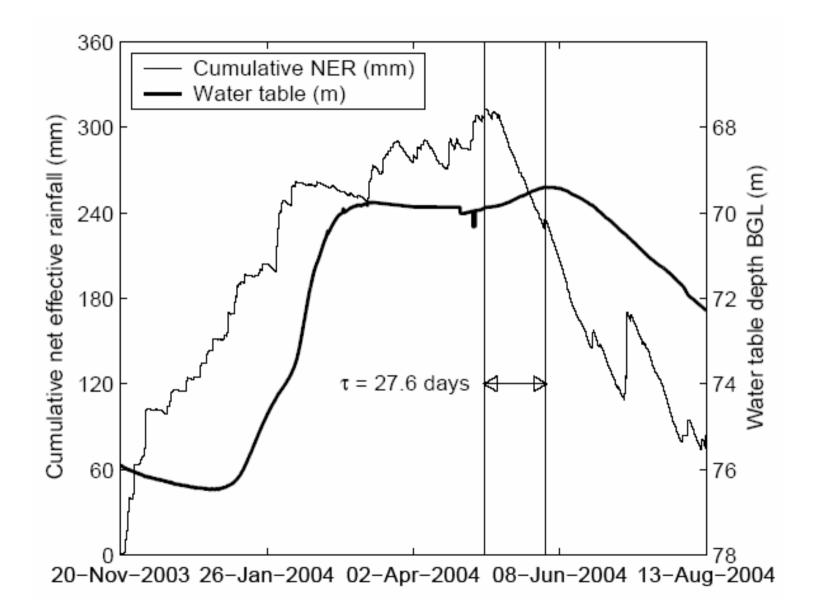
Recharge site instrumentation



Chalk unsaturated zone and groundwater - recharge period

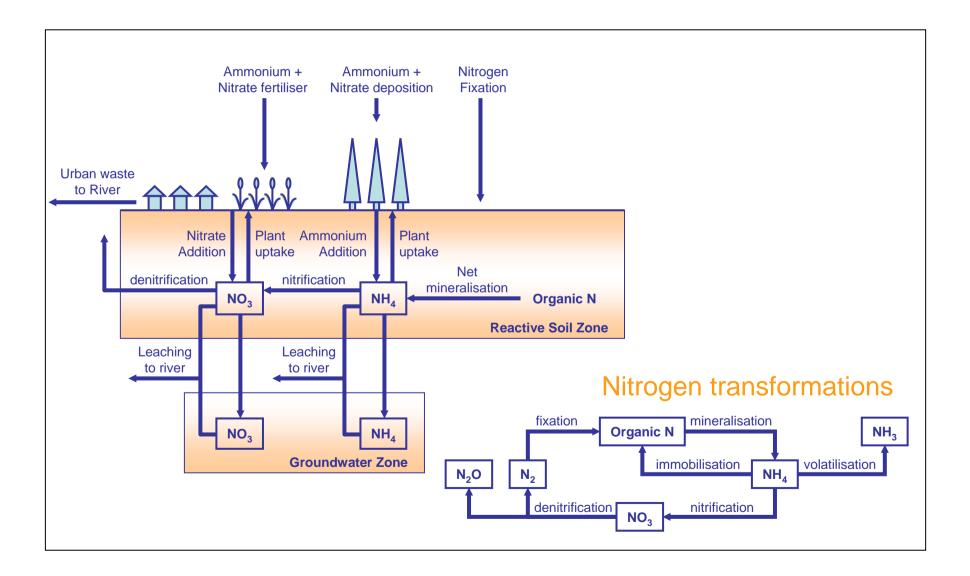


Effective rainfall and groundwater rise

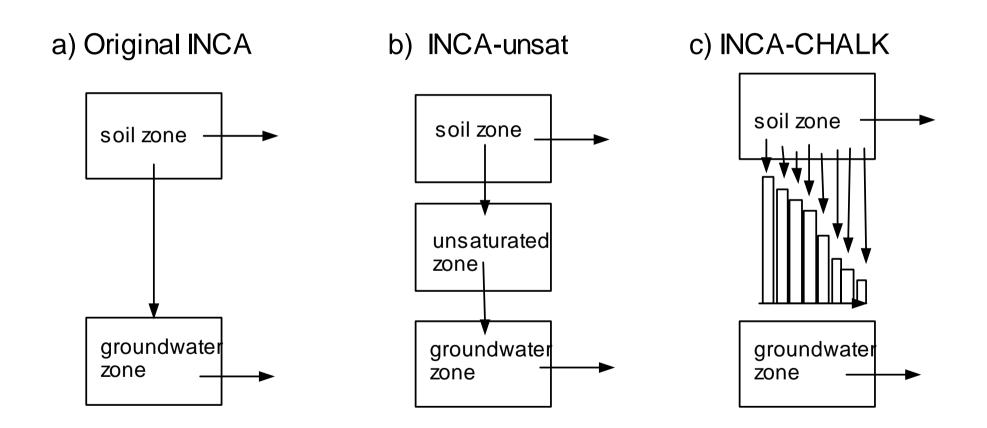


Modelling nutrients at catchment-scale

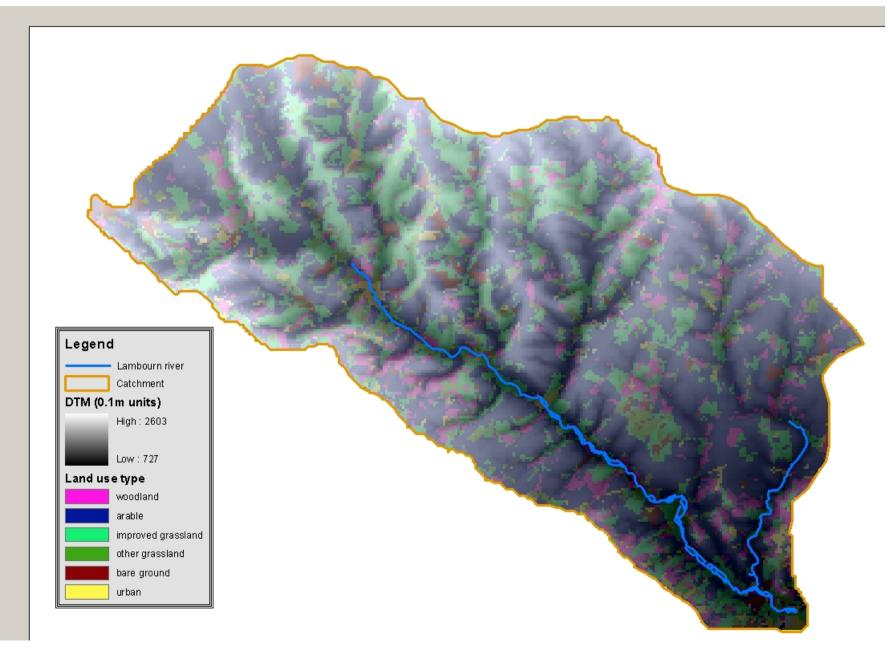
INCA nitrogen pathways and transformations



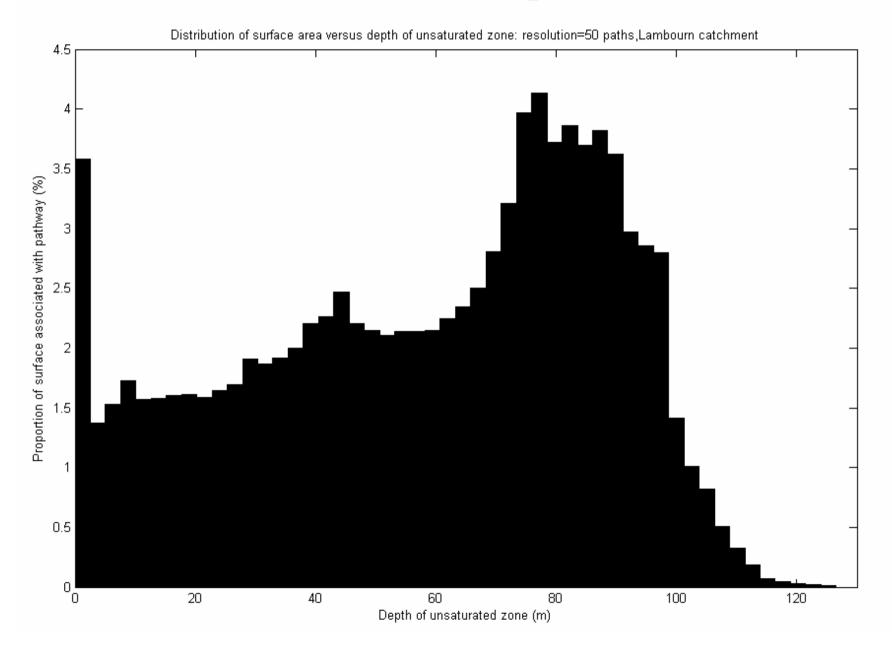
INCA-Chalk



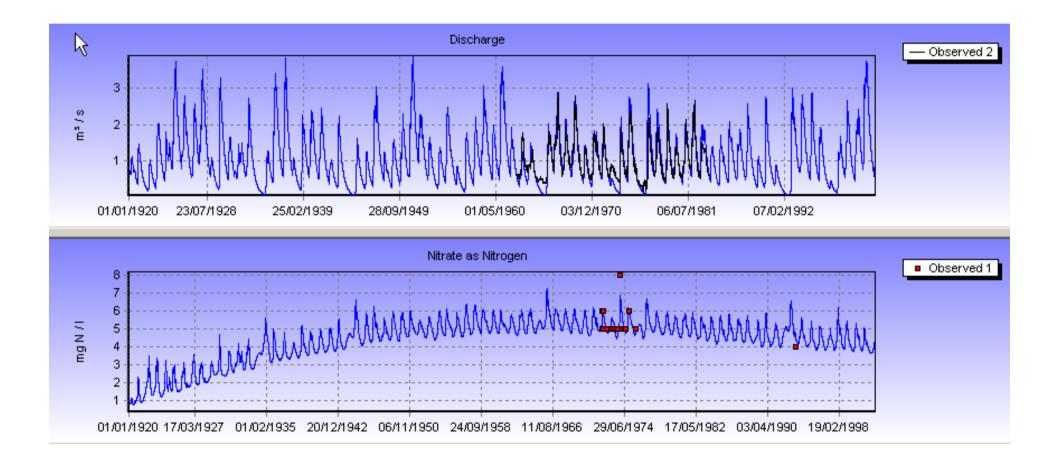
Initial trial: Lambourn catchment



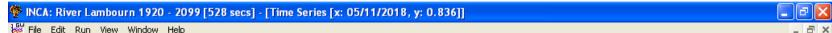
Travel time distributions through unsaturated zone



Hindcast simulation, INCA-Chalk, Lambourn: simulated versus observed flow and nitrate at Welford (EA data)



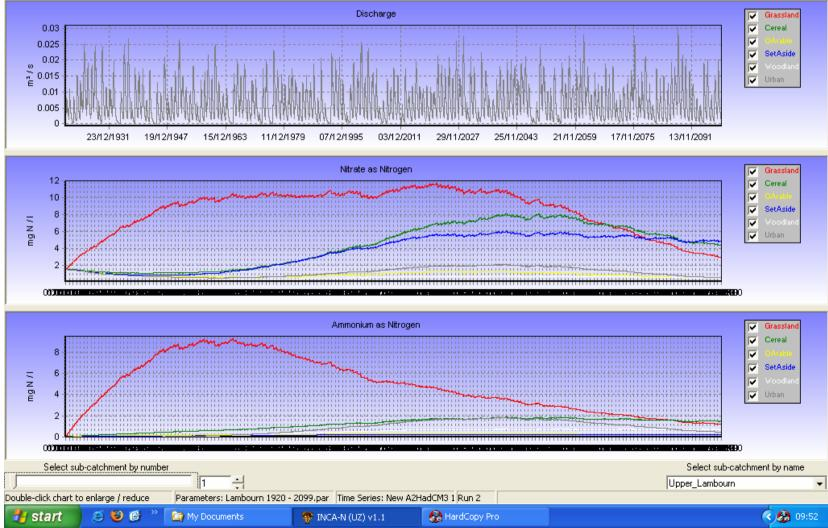
Groundwater with A2HADCM3 scenario, nitrate loading cut to zero from 2003



Results for Upper_Lambourn (Sub-catchment 1)

📽 🖬 📓 🐁 🗠 🐜 🖬 🥬 🕍 🖬 🖬 🕍 🕍





Some conclusions (1)

- Hydrological science has some way to go before understanding these Chalk systems can be thought of as sufficient to adequately manage water quality, wetlands, and individual abstractions without significant risk of error
- The management of riverine and riparian ecology requires a more detailed understanding of flow regimes than we currently have
- Interpretation of pumped borehole data can be misleading – the construction of a borehole and perturbation by pumping can change flow paths
- Unsaturated processes are important in solute transmission, in maintaining evaporation and potentially in maintaining drought flows

Some conclusions (2)

- At present regional numerical models simulate very few of the mechanisms discussed. The development of appropriate models to represent this sort of complexity is needed to help understand, predict behaviour of and design monitoring for catchments under changing land use and climate
- However, numerical models are the only way forward to integrate diverse data sets and provide a unified interpretation of hydrological and hydrogeological response – the EA plans for progressive development of regional models are an important step in this direction
- Simplified models can represent important characteristics of catchment-scale flow and solute transport, and provide useful support for policy and catchment scale management
- Integrated multidisciplinary research is essential to improve our understanding of groundwater systems; current momentum should be maintained